

All aboard!

This map gives detailed information about Chicago Transit Authority bus and elevated/subway train service, and shows Pace suburban bus and Metra commuter train routes in the CTA service area. It is updated regularly, and available at CTA rail stations, Metra downtown terminals, visitor centers, airports, or by calling the RTA. Travel Information Center number below.

Regional service overview

CTA runs buses (routes 1 to 206) and elevated/subway trains serving the city and 35 nearby suburbs. Most routes run daily through late evening, every 10 to 20 minutes. Sunday schedules apply on New Year's Day, Memorial Day, July 4th, Labor Day, Thanksgiving and Christmas.

PACE runs buses throughout the suburbs (routes 208 and above), and many routes connect with CTA. Major routes run daily through mid-evening, every 30 to 60 minutes. You can use your Ventra Card or Ventra Ticket, or your own personal contactless bankcard to ride.

METRA runs 11 suburban commuter train lines from several downtown Chicago terminals. Rush hour service is frequent; otherwise every 1 to 2 hours. Most routes run daily. Fares are separate, but a Link-Up Pass is available to Metra monthly ticketholders for use on CTA (weekdays 6am–9:30am and 3:30pm–7pm) or Pace (anytime).

SOUTH SHORE LINE runs commuter trains between downtown Chicago (Millennium and Van Buren stations) and South Bend Airport in Indiana. Daily service. Fares are separate.

For information

RTA Travel Information Center for CTA, Pace, Metra: 312-836-7000. Open daily 6am to 7pm. Maps and schedules can be mailed. Plan your trip online at rtachicago.org.

CTA website: Get schedules, see the CTA map, get Ventra information, read about CTA news, make comments, even order gifts at transitchicago.com.

Ventra website: ventrachicago.com
Pace website: pacebus.com
Metra website: metrail.com
South Shore Line website: nictd.com

CTA Customer Service: 1-888-YOUR-CTA (1-888-968-7282), weekdays 7am to 7pm. TTY: 1-888-CTA-TTY1 (1-888-282-8891), or feedback@transitchicago.com

Paratransit: Administered by Pace. For further information, call 1-847-364-PACE; TTY: 1-888-847-0093

Detailed fare information

| Base/regular fares | Full | Reduced | Student |
|--|---|------------------------------------|---------|
| Pay-per-ride fares, as deducted from value in a Ventra Transit Account | | | |
| 'L' train fare | \$2.50* | \$1.25 | 75¢ |
| Bus fare† | \$2.25 | \$1.10 | 75¢ |
| Transfer (up to two additional 'L' train or bus rides within two hours) | 25¢ | 15¢ | 15¢ |
| Passes | Full | Reduced | Student |
| Good for unlimited rides for one person, for full pass period, from first use; add to Ventra Transit Account | | | |
| 1-Day CTA Pass | \$10 | — | — |
| 3-Day CTA Pass | \$20 | — | — |
| 7-Day CTA Pass | \$28 | — | — |
| 7-Day CTA/Pace Pass | \$33** | — | — |
| 30-Day CTA/Pace Pass | \$105 | \$50*** | — |
| Other fares | Full | Reduced | Student |
| † CASH BUS FARE: Fare applies if using cash/coins directly at farebox when boarding. Exact fare required. No transfer privileges. | \$2.50 | \$1.25 | 75¢ |
| PAY-AS-YOU-GO (PAYG) FARE: You can pay a PAYG fare directly at bus or 'L' fare readers with a mobile Pay app or contactless bankcard (with symbol). You may notice a temporary \$5 pre-authorization, pending processing. Visit transitchicago.com/fares for more info on contactless payments. PAYG fares are the same on 'L' train or bus. | \$2.50 | \$1.25 | — |
| O'HARE 'L' TRAIN FARE: Deducted on entry at O'Hare station only, when using Ventra Transit Account pay-per-use value, mobile Pay app or contactless bankcard. | \$5 | \$1.25 | 75¢ |
| METRA LINK-UP PASS: Valid week days on CTA (6am-9:30am, and 3:30pm-7pm) and on Pace (any time). Sold by Metra; use with Metra monthly ticket. | \$55 | — | — |
| 128 SOLDIER FIELD EXPRESS (round-trip fare) | \$5 (Cash or Ventra cards only) | \$2.50 (Cash or Ventra cards only) | — |
| New Ventra cards and disposable Ventra tickets | | | |
| NEW VENTRA CARD: A new Ventra Card can be purchased from a Ventra farecard vending machine in any CTA train station, online at ventrachicago.com , by calling 1-877-NOW-VENTRA, or at hundreds of retailers around Chicago and the suburbs. The purchase fee is refunded onto the card's Transit Value Account upon registration of the card. | \$5 | — | — |
| VENTRA TICKET: A disposable Ventra Ticket can be purchased from a Ventra farecard vending machine in any CTA train station. Ticket cannot be reloaded. | — | — | — |
| SINGLE-RIDE: Ticket good for entry onto 'L' train or bus and two transfers, and includes Limited Use Media Fee for cost of the ticket. | \$3 (all stations except O'Hare); \$5 (at O'Hare) | — | — |
| 1-DAY PASS: Ticket good for 24 hours of riding from first use. Limited Use Media Fee waived. | \$10 | — | — |

Fares are subject to change.
 * Applies at all train stations except O'Hare, where a premium fare applies.

** 7-Day CTA/Pace Pass valid on CTA and Pace non-premium/subscription routes.
 *** Available only to riders with RTA-issued Reduced Fare permits.

Reduced fare program

The following groups are eligible to pay a reduced fare on CTA:

Children 7 through 11
 Each child pays a reduced fare.
Children under 7 ride free with a fare-paying customer.

Seniors 65+ and customers with disabilities with RTA Reduced Fare Permit
 For application information, call 312-913-3110.

Qualifying riders can pay a reduced fare with RTA- or CTA-issued permits or Ventra (notify rail station staff or driver before paying with full fare Ventra Card or bankcard).

Student fare program

The Student Reduced Fare is for **children ages 7-20 with valid CTA Student Riding Permit**.

Valid on school days only between 5:30am and 8:30pm.
 Obtain Permit through school; otherwise fill out an application on the CTA website.

Free ride programs

The following groups are eligible to ride free on CTA:

Qualifying seniors and customers with disabilities
 Qualifying seniors ages 65+ and customers with disabilities who are enrolled in the Illinois Department on Aging Benefit Access Program and have a valid Regional Transportation Authority (RTA) Circuit Ride Free Permit are eligible to ride free. Call RTA at 312-913-3110 or visit rtachicago.org for info regarding the Circuit Ride Free Program.


Military personnel

Any active duty military personnel in full uniform with US Armed Forces ID, and active duty military personnel and qualifying disabled veterans with a CTA Military Service Pass ride free on CTA buses and trains.

Chicago Transit Authority

Bus & Rail MAP

June 2020



transitchicago.com



Service overview

Buses

Most routes run daily through late evening, every 10 to 20 minutes (see First Bus/Last Bus Times). All scheduled routes have timetables. Sunday schedules apply on New Year's Day, Memorial Day, July 4th, Labor Day, Thanksgiving and Christmas.

Always check the destination sign; not all buses travel to the end of the line. Also, a few routes have branches.

Buses stop about every two blocks at posted signs, which give basic route and service information. The Owl () symbol indicates all-night service (Owl service runs every 30 minutes).

All buses are accessible (). Operators deploy ramps on request. All stops are announced. All buses have bike racks.



Trains

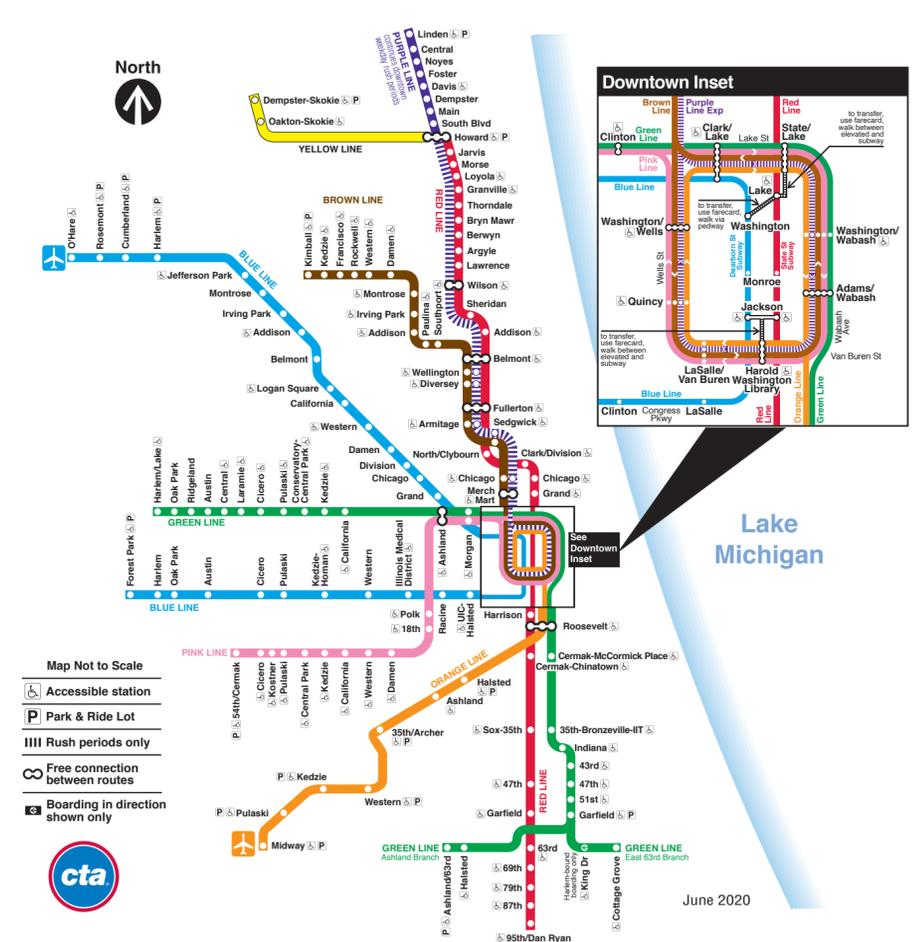
Each rail line has a color name. All lines run daily except the Purple Line Express to Downtown. Trains run about every 7 to 10 minutes, and every 10 to 15 minutes in later evenings (see First Train/Last Train Times for hours). There are free connections between all rail lines marked with . Accessible stations are marked with .

At stations, a Customer Assistant is on duty to help you. Customer Assistance call buttons are located near turnstiles and on platforms. Obtain a CTA system map, Downtown Transit Sightseeing Guide, or a timetable from rail station brochure racks. Train frequencies are posted. See "Bike & Ride" section below for bicycle policies.

Signs on stations indicate rail routes and destinations. Trains are marked with front and side signs indicating destination. Rail maps are posted in all rail cars. Stops and connections are announced.



Rail system map



Detailed train information

First train/last train times

| ROUTE | Monday–Friday | Saturday | Sunday/Holiday |
|--|--------------------------------|--|------------------------------|
| BLUE LINE ... Between O'Hare Airport and Forest Park | | | |
| O'Hare to Forest Park Forest Park to O'Hare | Service at all times every day | | |
| BROWN LINE ... Between Kimball and Downtown | | | |
| Kimball to Loop 'L' Loop 'L' to Kimball | 4:00a-1:30a 4:31a-2:01a | 4:00a-1:30a 4:31a-2:01a | 5:00a-1:00a 5:31a-1:31a |
| BROWN LINE ... Between Kimball and Belmont | | | |
| Kimball to Belmont Belmont to Kimball | 4:00a-1:30a 4:59a-2:29a | 4:00a-1:30a 4:59a-2:29a | 5:00a-1:00a 5:59a-1:59a |
| GREEN LINE ... Between Harlem/Lake and Cottage Grove or Ashland/63rd | | | |
| Harlem to Cottage Grove Cottage Grove to Harlem | 4:00a-12:45a 4:05a-1:00a | 5:00a-12:45a 5:15a-1:00a | 5:00a-12:45a 5:15a-1:00a |
| Harlem to Ashland/63rd Ashland/63rd to Harlem | 4:10a-1:00a 3:50a-12:40a | 5:15a-1:00a 4:55a-12:40a | 5:15a-1:00a 4:55a-12:40a |
| ORANGE LINE ... Between Midway Airport and Downtown | | | |
| Midway to Loop 'L' Loop 'L' to Midway | 3:30a-1:05a 3:50a-1:25a | 4:00a-1:05a 4:20a-1:25a | 4:30a-1:05a 4:50a-1:25a |
| PINK LINE ... Between 54th/Cermak and Downtown | | | |
| 54th/Cermak to Loop 'L' Loop 'L' to 54th/Cermak | 4:00a-1:00a 4:25a-1:25a | 5:00a-1:00a 5:25a-1:25a | 5:00a-1:00a 5:25a-1:25a |
| PURPLE LINE ... Shuttle Between Linden and Howard | | | |
| Linden to Howard Howard to Linden | 4:45a-1:25a 4:25a-1:05a | 5:30a-2:10a 5:05a-1:25a | 6:30a-1:40a 6:05a-1:20a |
| * On Fridays trains operate 40 minutes later - last train leaves Howard at 1:45am and Linden at 2:05am | | | |
| PURPLE LINE ... Express Between Linden and Downtown | | | |
| Linden to Loop 'L' | 5:15a-9:25a 2:25p-6:30p | At other times, make a free connection between the Red Line and Purple Line Shuttle at Howard. | |
| Loop 'L' to Linden | 5:55a-10:05a 3:05p-7:10p | | |
| RED LINE ... Between Howard and 95th/Dan Ryan | | | |
| Howard to 95th/Dan Ryan 95th/Dan Ryan to Howard | Service at all times every day | | |
| YELLOW LINE ... Between Howard and Dempster-Skokie | | | |
| Dempster-Skokie to Howard Howard to Dempster-Skokie | 5:00a-11:20p 4:45a-11:05p | 6:30a-11:15p 6:15a-11:00p | 6:30a-11:15p 6:15a-11:00p |

* Operates until midnight for all Cubs night games and selected special events. Call 312-836-7000 for information.

20J0021

Bus and train tracker

Get estimated arrivals with **CTA Bus Tracker™** and **CTA Train Tracker™**

Transit trackers from CTA help take waiting out of your trip. With estimated arrivals from CTA Bus Tracker™ and CTA Train Tracker™, you can rest easier and spend less time waiting and more time doing.



Information on both bus and train service is available on the Web, in apps, by text message and on digital signs at many CTA bus stops and train stations. (Look for arrivals on either side of the outside roof on bus shelters or on electronic signs in train stations!)

Text us like we're your new best friend

Before you go, look up estimated arrivals using either CTA Bus Tracker or CTA Train Tracker on our website and take note of the text messaging instructions. They look like this:

Text **CTABUS 550** to **41411** for estimated arrivals.
 Text **CTATRAIN THOR** to **41411** for estimated arrivals.

Be sure to write your text with "ctabus" or "ctatrain", then a space, then the stop ID. If you don't know the ID for the stop you're going to use in advance, you can look up bus and train stop IDs by texting CTABUS [ROUTE] or CTATRAIN [ROUTE COLOR] to 41411.

Otherwise, specific instructions are now posted at the bottom of each CTA bus stop sign and on timetable posters located in each train station.

Visit transitchicago.com/howto for more detailed information, advanced options, and complete lists of stop IDs. Note: Message and data rates may apply. Check with your mobile carrier first. If you need help, e-mail us at feedback@transitchicago.com.

More information

Park & ride at stations

Pay at pay station as directed.
 Visit transitchicago.com/parkandride for complete parking information.

| Rail Line | Station | Cost and Time limit* | Spaces |
|-------------------|-----------------|--|--------|
| BLUE | Rosemont | \$7 for 0-14 hours \$9 for 14-18 hours \$13 for 18-24 hours | 750 |
| BLUE | Cumberland | \$6 for 0-12 hrs; graduated rates for weekdays see transitchicago.com/parkandride for more details | 1633 |
| BLUE (CHRG) | Harlem | \$7 for 12 hours | 53 |
| BLUE | Forest Park | \$6 for 12 hours | 650 |
| BROWN | Kimball | \$6 for 12 hours (weekdays) \$5 for 12 hours (weekends) | 73 |
| GREEN | Ashland/63rd | \$2 for 12 hours | 235 |
| GREEN | Garfield | \$2 for 12 hours | 117 |
| ORANGE | Midway | \$7 for 12 hours | 299 |
| ORANGE | Pulaski | \$6 for 12 hours (weekdays) \$5 for 12 hours (weekends) | 390 |
| ORANGE | Kedzie | \$2 for 12 hours | 157 |
| ORANGE | Western | \$5 for 12 hours | 200 |
| ORANGE | 35th/Archer | \$6 for 12 hours (weekdays) \$5 for 12 hours (weekends) | 69 |
| ORANGE | Halsted | \$7 for 12 hours | 31 |
| PINK | 54th/Cermak | \$2 for 12 hours | 175 |
| PURPLE | Linden | \$4 for 24 hours | 328 |
| RED/PURPLE/YELLOW | Howard | \$6 for 12 hours with ticket validation | 592 |
| YELLOW | Dempster-Skokie | \$2 for 24 hours in north lot \$3 for 24 hours in south lot | 441 |

*Rates subject to change

Bike & ride

Bicycles can be carried on CTA trains and on bus bicycle racks. Bicycles are permitted on trains weekdays (except from 7am to 9am and 4pm to 6pm), and all day on Saturdays, Sundays and holidays (except July 4th and other periods of crowding; check customer alerts). Over 90 stations have indoor or sheltered bicycle parking.

Limit two bicycles per train car or bus. Restrictions apply to customers under age 14. Bike & Ride brochures are available at CTA rail stations, or by calling 312-836-7000. You can also visit CTA's website at transitchicago.com/bikeandride.

Accessibility

Accessible bus service

All CTA buses are accessible to people with disabilities. CTA buses "kneel" on request, lowering the bus to curb height. All buses also have ramps at the forward doors; anyone can ask for the ramp to be deployed.

Other accessibility features include priority seats and wheelchair securement areas. Automated voice announcements — both interior and exterior — help make stop, route and other information accessible to people who are blind or visually impaired. LED signage on CTA's buses enables people who are deaf or hearing impaired access to this same information.

Accessible rail service

All CTA trains provide space for wheelchairs and have a designated wheelchair securement area. All CTA railcars have Braille signage, priority seats, and both interior and exterior stop and route recorded voice announcements.

"Gap fillers" are available at all stations to bridge the space between platform and train. If you need a gap filler to get on a train, ask the Customer Assistant or train operator for assistance.

Accessible stations have elevators and/or ramps to help customers reach platforms. Elevator status is updated hourly. For information on elevators that are temporarily out of service:

- call 1-888-YOUR-CTA (1-888-968-7282), wait for prompts, then press 7.
- call 1-888-CTA-TTY1 (1-888-282-8891) (for hearing impaired).
- go to "Elevator Alerts" page on transitchicago.com.

Priority seating

Priority seating is for customers with disabilities and seniors. Please move from a priority seat when requested. Please allow customers with disabilities to board CTA buses and trains first.

Customers who use wheelchairs or scooters have top priority to the flip-seat wheelchair securement areas on CTA buses and trains. Customers with other disabilities and seniors have top priority to the fixed priority seats on all of our vehicles. All other customers may sit in these seats unless they are needed by customers with disabilities or seniors.

First bus / last bus times

All CTA and Pace buses are accessible & to people with disabilities. Use this chart to determine days, hours of service, where each route begins and ends, and first and last buses in each direction on each route.

CTA's Bus Tracker website (ctabustracker.com) is your source to check the location and estimated arrival times of your bus via computer or web-enabled mobile device. See Bus and Train Tracker panel below and left for more information.

| | | |
|-------------------------------|--------------------------------------|-----------------------------|
| Rail Line References | (Pink) = Pink Line | (Brown) = Brown Line |
| (Orange) = Orange Line | (Red) = Red Line | (Blue) = Blue Line |
| (Purple) = Purple Line | (Yellow) = Yellow Line | |
| (Green) = Green Line | (R-P-Y) = Red, Purple, Yellow | |

| # ROUTE & TERMINALS | WEEKDAYS | SATURDAY | SUN./HOL. |
|---------------------|----------|----------|-----------|
|---------------------|----------|----------|-----------|

| | | | | |
|----------|---|------------------------------|--|--|
| 1 | Bronzeville/Union Station Indiana/35th north to Union Station | 4:54a-9:00a & 2:25p-6:25p | | |
| | Union Station south to Michigan/34th | 6:15a-9:00a & 3:00p-7:00p | | |

| | | | | |
|----------|---|------------------------------|--|--|
| 2 | Hyde Park Express 60th/Cottage Grove north to Navy Pier | 6:00a-9:20a & 3:40p-6:05p | | |
| | Navy Pier south to 60th/Cottage Grove | 6:55a-9:20a & 3:30p-7:05p | | |
| | <ul style="list-style-type: none"> No stops between Hyde Park area and Columbus/11th (Museum Campus). AM rush: Clockwise loop in Hyde Park, enters Lake Shore Drive NB at 47th; exits SB at 57th. PM rush: Counterclockwise loop in Hyde Park, enters Lake Shore Drive NB at 57th; exits SB at 47th. | | | |

| | | | | |
|----------|--|--------------|--------------|--------------|
| 3 | King Drive 95th/St. Lawrence north to Fairbanks/Huron | 4:25a-11:05p | 5:50a-11:00p | 5:55a-11:00p |
| | Fairbanks/Erie south to 95th/St. Lawrence | 5:40a-12:25a | 5:30a-12:15a | 7:05a-12:10a |
| | <ul style="list-style-type: none"> Earlier weekday southbound service from 25th/Michigan starts at 5:00am. Earlier Saturday northbound service from 79th/King Dr starts at 4:25am. | | | |

| | | | | |
|----------|---|--------------|--------------|--------------|
| 4 | Collaie Grove ▲ 115th/Cottage Grove north to Columbus/S. Water | 5:05a-10:10p | 6:00a-10:05p | 7:05a-10:10p |
| | Columbus/S. Water south to 115th/Cottage Grove | 5:15a-8:25p | 6:20a-8:25p | 5:15a-8:30p |
| | 95th-Chicago State Univ. north to Columbus/S. Water | 4:10a-6:10p | 9:00a-5:30p | see note |
| | Columbus/S. Water south to 95th-Chicago State Univ. | 6:45a-11:50p | 9:50a-11:50p | see note |
| | <ul style="list-style-type: none"> Overnight (Owl) buses operate between 63rd/Cottage Grove and Columbus/South Water. Additional weekday northbound service from 56th/Chicago State University (CSU) to Columbus/South Water 10:35pm to 11:35pm. Limited Sunday service to/from 95th/St. Lawrence/Chicago State University (CSU). Service to/from CSU also provided by #3 buses. | | | |

| | | | | |
|-----------|---|--------------|--------------|--------------|
| N5 | South Shore Night Bus ▲ 95th/Dan Ryan & (Red) north to 69th/Dan Ryan & (Red) | 11:50p-4:20a | 11:50p-4:20a | 11:50p-4:50a |
| | 69th/Dan Ryan & (Red) south to 95th/Dan Ryan & (Red) | 12:15a-4:45a | 12:15a-4:45a | 12:15a-5:15a |

| | | | | |
|----------|--|--------------|--------------|---------------|
| 6 | Jackson Park Express 79th/South Shore north to Wacker/Columbus | 4:00a-11:50p | 4:45a-12:05a | 4:55a-12:00pm |
| | Wacker/Columbus south to 79th/South Shore | 5:00a-1:00a | 5:40a-1:00a | 5:50a-1:00a |
| | <ul style="list-style-type: none"> No stops between 47th/Lake Park and Columbus/11th (Museum Campus). | | | |

| | | | | |
|----------|---|-------------|--|--|
| 7 | Harrison Harrison/Central east to Michigan/Ida B. Wells | 6:10a-9:05p | | |
| | Michigan/Ida B. Wells west to Harrison/Central | 6:00a-8:45p | | |

| | | | | |
|----------|---|--------------|--------------|--------------|
| 8 | Halsted Halsted/79th north to Broadway/Waveland | 4:05a-12:30a | 3:40a-12:30a | 4:05a-12:30a |
| | Broadway/Waveland south to Halsted/79th | 4:05a-12:40a | 4:05a-12:40a | 5:00a-12:30a |

| | | | | |
|-----------|--|-------------|-------------|-------------|
| 8A | South Halsted Halsted/119th north to 79th/Perry | 6:00a-8:30p | See Below | See Below |
| | 79th/Perry south to Halsted/119th | 6:00a-8:30p | See Below | See Below |
| | Halsted/127th north to 79th/Perry | 9:10a-2:20p | 6:00a-8:35p | 6:00a-8:35p |
| | 79th/Perry south to Halsted/127th | 8:30a-1:35p | 5:25a-8:00p | 5:25a-8:00p |
| | <ul style="list-style-type: none"> Face bus #352 provides limited stop service at all times south of 95th Street. | | | |

| | | | | |
|----------|--|-------------------------------|---------------|---------------|
| 9 | Ashland ▲ Ashland/95th north to Clark/Belle Plaine | 2:50a-12:00pm | 2:50a-12:00pm | 2:50a-12:00pm |
| | Clark/Belle Plaine south to Ashland/95th | 4:15a-1:25a | 4:15a-1:30a | 4:15a-1:25a |
| | <ul style="list-style-type: none"> Overnight (Owl) buses operate between 95th/Dan Ryan & (Red) station and North/Clark. | | | |
| | Vincennes/104th north to Clark/Belle Plaine | 6:00a-9:10a & 2:35p-7:15p | | |
| | Clark/Belle Plaine south to Vincennes/104th | 4:30a-7:10a & 12:30p-5:05p | | |

| | | | | |
|-----------|---|------------------------------|--|--|
| X9 | Ashland Express ▲ Ashland/95th north to Irving Park/Sheridan | 6:00a-9:00a & 2:50p-6:00p | | |
| | Irving Park/Sheridan south to Ashland/95th | 6:00a-9:05a & 2:55p-6:00p | | |
| | <ul style="list-style-type: none"> Additional earlier and later service between 74th/Ashland and Irving Park/Sheridan. | | | |

| | | | | |
|-----------|--|-------------|-------------|-------------|
| 10 | Museum of Science & Industry Michigan/Chestnut south to Museum | 8:55a-3:55p | 8:55a-3:55p | 8:55a-3:55p |
| | Museum north to Michigan/Chicago | 9:40a-6:10p | 9:40a-4:40p | 9:40a-4:40p |
| | <ul style="list-style-type: none"> Operates daily Memorial Day through Labor Day. No stops between Columbus/11th (Museum Campus) and Museum of Science and Industry. | | | |

| | | | | |
|-----------|--|-------------|-------------|-------------|
| 11 | Lincoln Western & (Brown) north to Howard/McCormick | 6:00a-7:00p | 7:10a-7:00p | 7:05a-6:30p |
| | Howard/McCormick south to Western & (Brown) | 6:25a-7:30p | 7:35a-7:30p | 7:30a-7:00p |
| | <ul style="list-style-type: none"> Every 30 minutes Sundays and holidays. | | | |

| | | | | |
|-----------|---|--------------|--------------|--------------|
| 12 | Roosevelt Central/Harrison east to 16th/Indiana | 4:10a-12:30a | 4:10a-12:30a | 4:35a-12:30a |
| | 16th/Indiana west to Central/Harrison | 4:05a-12:25a | 4:15a-12:30a | 4:15a-12:40a |

| | | | | |
|------------|--|--------------|--------------|--------------|
| J14 | Jeffery Jump 103rd/Stony Island north to Washington/Jefferon | 3:45a-10:20p | 5:15a-9:00p | 6:20a-8:00p |
| | Washington/Jefferon south to 103rd/Stony Island | 5:35a-11:10p | 7:15a-11:05p | 8:15a-10:00p |
| | <ul style="list-style-type: none"> No stops between Jeffery/11th (Museum Campus) and 103rd/Stony Island. Fewer stops between 103rd and 67th - see map on other side. | | | |

| | | | | |
|-----------|---|--------------|--------------|--------------|
| 15 | Jeffery Local 103rd/Stony Island north to 47th/Dan Ryan & (Red) | 4:00a-12:05a | 4:30a-12:10a | 4:40a-12:10a |
| | 47th/Dan Ryan & (Red) south to 103rd/Stony Island | 4:50a-1:00a | 5:20a-1:10a | 5:25a-1:00a |

| | | | | |
|-----------|--|-------------|-------------|-------------|
| 18 | 16th/18th 16th/Cicero east to Roosevelt & (Red, Green, Orange) | 6:00a-8:20p | 7:00a-7:00p | 8:00a-7:00p |
| | Roosevelt & (Red, Green, Orange) west to 16th/Cicero | 6:00a-9:10p | 7:00a-7:50p | 7:55a-7:45p |

| | | | | |
|-----------|--|--|--|--|
| 19 | United Center Express For Bulls and Blackhawks games, and selected events at United Center. Call 312-836-7000 for information. Buses operate frequently from Michigan & Randolph, starting 90 minutes before event, until start of event. After event, every few minutes for up to 1 hour. | | | |
| | <ul style="list-style-type: none"> No stops between Halsted/Randolph and United Center. | | | |

| | | | | |
|-----------|--|------------------------------|-----------|-----------|
| 20 | Madison ▲ Between Austin & Michigan | All times | All times | All times |
| | Madison/Austin east to Randolph/Columbus | 4:10a-8:25a & 1:50p-6:30p | | |
| | Randolph/Columbus west to Madison/Austin | 5:00a-9:35a & 2:45p-7:30p | | |

| | | | | |
|-----------|--|--------------|--------------|--------------|
| 21 | Cermak 54th/Cermak & (Pink) east to Mercy Hospital | 4:10a-10:30p | 4:10a-10:55p | 5:50a-10:30p |
| | Mercy Hospital west to 54th/Cermak & (Pink) | 4:45a-11:20p | 5:00a-11:20p | 6:40a-11:20p |
| | North Riverside Mall east to Mercy Hospital | 4:55a-10:20p | 8:00a-10:40p | 8:55a-8:35p |
| | Mercy Hospital west to North Riverside Mall | 4:45a-11:20p | 4:55a-11:20p | 8:00a-7:40p |
| | <ul style="list-style-type: none"> Late eastbound service from North Riverside Mall to Cermak/Pulaski weekdays until 12:10am and Saturdays until 12:15am. | | | |

| | | | | |
|-----------|--|-----------|-----------|-----------|
| 22 | Clark ▲ Between Howard & (Red, Purple, Yellow) & Clark/Harrison | All times | All times | All times |
|-----------|--|-----------|-----------|-----------|

| | | | | |
|-----------|---|-------------------------------|--|--|
| 24 | Wentworth 79th/Vincennes north to Dearborn/Randolph | 5:45a-7:40p | | |
| | Clark/Lake south to 79th/Vincennes | 6:40a-8:30p | | |
| | 87th/Racine north to Dearborn/Randolph | 7:00a-9:20a & 1:40p-7:30p | | |
| | Clark/Lake south to 87th/Racine | 6:40a-8:30a & 12:30p-6:00p | | |

| | | | | |
|-----------|--|-------------|--|--|
| 26 | South Shore Express 103rd/Stony Island north to Chicago/Fairbanks | 4:15a-1:45p | | |
| | Chicago/Mies south to 103rd/Stony Island | 1:15p-9:20p | | |
| | <ul style="list-style-type: none"> No stops between 67th/Jeffery and Columbus/11th (Museum Campus). | | | |

| | | | | |
|-----------|--|------------------------------|--------------|---------------|
| 28 | Stony Island 103rd/Stony Island north to 47th/Lake Park | 4:00a-11:45p | 4:45a-12:00p | 5:05a-12:00pm |
| | 47th/Lake Park south to 103rd/Stony Island | 4:35a-12:25a | 5:10a-12:30a | 5:30a-12:30a |
| | Oliver-Harvey College north to 47th/Lake Park | 5:50a-10:20p | | |
| | 47th/Lake Park south to Oliver-Harvey College | 5:35a-9:45p | | |
| | Oliver-Harvey College north to Union Station | 5:50a-8:55a & 3:25p-5:05p | | |
| | Union Station south to Oliver-Harvey College | 7:00a-9:20a & 3:50p-6:40p | | |
| | <ul style="list-style-type: none"> No stops between 47th/Lake Park and Columbus/11th (Museum Campus). | | | |

| | | | | |
|-----------|--|--------------|--------------|--------------|
| 29 | State 95th/Dan Ryan & (Red) north to Navy Pier | 4:00a-11:30p | 4:00a-11:30p | 4:00a-11:30p |
| | Navy Pier south to 95th/Dan Ryan & (Red) | 5:00a-12:30a | 5:00a-12:30a | 5:00a-12:35a |

| | | | | |
|-----------|--|--------------|--------------|--------------|
| 30 | South Chicago Hegewisch Station north to 69/Dan Ryan & (Red) | 4:30a-10:30p | 4:55a-10:30p | |
| | 69/Dan Ryan & (Red) south to Hegewisch Station | 4:40a-10:30p | 5:0a-10:30p | |
| | Hegewisch Station north to 79th/South Chicago | 4:30a-10:30p | 4:55a-10:30p | 6:00a-9:45p |
| | 79th/South Chicago south to Hegewisch Station | 4:50a-10:40p | 6:00a-10:40p | 6:40a-10:30p |
| | <ul style="list-style-type: none"> Every 30 minutes early mornings and after 6:30pm weekdays, and after 8:00pm Sat/Sun/Hol. | | | |

| | | | | |
|-----------|---|-------------|--|--|
| 31 | 31st Ashland & (Orange) east to 33rd Place/King Drive | 6:30a-7:00p | | |
| | 33rd Place/King Drive west to Ashland & (Orange) | 7:00a-7:00p | | |

| | | | | |
|-----------|--|-----------|-----------|-----------|
| 34 | South Michigan ▲ Between 131st/Elis and 95th/Dan Ryan & (Red) | All times | All times | All times |
|-----------|--|-----------|-----------|-----------|

| | | | | |
|-----------|---|--------------|--------------|--------------|
| 35 | 31st/35th 36th/Kedzie east to 35th/Cottage Grove | 4:00a-11:20p | 4:00a-11:25p | 4:00a-11:20p |
| | 35th/Cottage Grove west to 36th/Kedzie | 4:30a-11:50p | 4:30a-11:55p | 4:30a-11:50p |
| | Cicero/24th Pl east to 35th/Cottage Grove | 5:00a-8:00p | 5:00a-8:00p | 5:10a-8:00p |
| | 35th/Cottage Grove west to Cicero/24th Pl | 4:30a-7:00p | 4:30a-6:50p | 4:30a-7:00p |
| | <ul style="list-style-type: none"> Extended to 31st St. Beach on weekends and holidays from Memorial Day weekend through Labor Day, 9:10am-9:40pm. | | | |

| | | | | |
|-----------|--|--------------|--------------|--------------|
| 36 | Broadway Clark/Devon south to LaSalle Metra | 4:00a-11:20p | 4:20a-11:20p | 4:20a-11:20p |
| | LaSalle Metra north to Clark/Devon | 4:55a-12:30a | 4:55a-12:40a | 5:00a-12:30a |
| | <ul style="list-style-type: none"> After 10:30pm daily, buses begin and end their trips at DesPlaines/Harrison (instead of Wells/Harrison). | | | |

| | | | | |
|-----------|---|-------------|--|--|
| 37 | Sedgwick Fullerton & (Red, Brown, Purple Express) south to Clinton (Blue) | 6:05a-6:55p | | |
| | Clinton (Blue) north to Fullerton & (Red, Brown, Purple Express) | 6:40a-7:30p | | |

| | | | | |
|-----------|--|--------------|-------------|-------------|
| 39 | Pershing 38th/St. Louis east to 40th/Lake Park | 5:00a-10:00p | 7:30a-5:15p | 7:30a-5:15p |
| | 40th/Lake Park west to 38th/St. Louis | 5:40a-10:40p | 8:10a-6:00p | 8:10a-6:00p |

| | | | | |
|-----------|--|--------------|-------------|-------------|
| 43 | 43rd Root/Halsted east to Oakwood/43rd | 5:00a-8:10p | 6:40a-6:50p | 7:00a-6:50p |
| | Oakwood/43rd west to Root/Halsted | 5:20a-8:00p | 7:05a-7:15p | 7:20a-7:15p |
| | 47th/Dan Ryan & (Red) east to Oakwood/43rd | 5:05a-10:40p | | |
| | Oakwood/43rd west to 47th/Dan Ryan & (Red) | 5:20a-10:55p | | |

| # ROUTE & TERMINALS | WEEKDAYS | SATURDAY | SUN./HOL. |
|---------------------|----------|----------|-----------|
|---------------------|----------|----------|-----------|

| | | | | |
|-----------|--|--------------|-------------|-------------|
| 44 | Wallace/Racine Racine/87th north to Halsted & (Orange) | 4:30a-9:40p | 8:00a-6:00p | 9:00a-6:00p |
| | Halsted & (Orange) south to Racine/87th | 5:15a-10:25p | 8:50a-6:45p | 9:45a-6:45p |

| | | | | |
|-----------|---|--------------|--------------|--------------|
| 47 | 47th Midway & (Orange) east to 47th/Lake Park | 4:00a-12:35a | 4:00a-12:40a | 4:00a-12:35a |
| | 47th/Lake Park west to Midway & (Orange) | 4:00a-12:40a | 4:00a-12:40a | 4:00a-12:40a |
| | <ul style="list-style-type: none"> Every 30 minutes Sunday and holiday middays west of Kedzie. | | | |

| | | | | |
|-----------|--|------------------------------|--|--|
| 48 | South Damen 87th/Damen north to Western & (Orange) | 6:35a-9:25a & 2:05p-6:05p | | |
| | Western & (Orange) south to 87th/Damen | 6:30a-9:30a & 2:35p-6:40p | | |

| | | | | |
|-----------|--|-----------|-----------|-----------|
| 49 | Western ▲ Between Western/79th and Western/Berwyn (5300N) | All times | All times | All times |
|-----------|--|-----------|-----------|-----------|

| | | | | |
|------------|---|--------------|--------------|--------------|
| 49B | North Western Western & (Brown) north to Western/Howard | 4:20a-12:20a | 4:20a-12:20a | 5:20a-12:20a |
| | Western/Howard south to Western & (Brown) | 4:35a-12:35a | 4:35a-12:40a | 5:35a-12:35a |

| | | | | |
|------------|---|------------------------------|--|--|
| X49 | Western Express ▲ Western/79th north to Western/Berwyn (5300N) | 5:30a-9:00a & 2:30p-5:30p | | |
| | Western/Berwyn south to Western/79th | 6:00a-9:00a & 2:30p-5:30p | | |
| | <ul style="list-style-type: none"> Limited stops along entire route. | | | |

| | | | | |
|-----------|---|--------------|--------------|--------------|
| 50 | Damen 35th/Archer & (Orange) north to Ashland/Clark | 5:35a-11:15p | 6:10a-11:10p | 6:05a-11:05p |
| | Ashland/Clark south to 35th/Archer & (Orange) | 4:30a-10:00p | 5:00a-10:00p | 5:00a-10:00p |

| | | | | |
|-----------|--|-------------|-------------|-------------|
| 51 | 51st Kedzie & (Orange) east to 47th/Dan Ryan & (Red) | 6:00a-8:50p | 6:00a-8:50p | 8:00a-8:50p |
| | 47th/Dan Ryan & (Red) west to Kedzie & (Orange) | 5:35a-8:30p | 5:35a-8:30p | 7:35a-8:30p |

| | | | | |
|-----------|--|--------------|--------------|--------------|
| 52 | Kedzie Kedzie/63rd north to Kedzie/Chicago | 4:30a-10:40p | 5:00a-10:40p | 6:00a-10:20p |
| | Kedzie/Chicago south to Kedzie/63rd | 4:50a-11:00p | 5:20a-10:40p | 6:10a-10:4 |

Quick Ride Guide

To major attractions from the downtown (Loop) area daily. The **Chicago Visitor Center** is located Downtown at Macy's on State Street. Please visit ChooseChicago.com for visitor information. Department of Cultural Affairs and Special Events hotline: 312-744-3370.

Adler Planetarium** bus 146 south on State
Chicago Children's Museum* bus 29 north on State or bus 124 east on Washington
Chicago History Museum* buses 22, 36 north on Dearborn
Chinatown Red Line train (State Street Subway) south to Cermak-Chinatown or bus 62 south on State
Field Museum** bus 146 south on State
Frank Lloyd Wright District, Oak Park Green Line train west to Oak Park Ave.
Garfield Park Conservatory Green Line train west to Conservatory
Guaranteed Rate Field (White Sox) Red Line (State Street Subway) south to Sox-35th or Green Line (Loop Elevated) train south to 35th-Bronzeville-IT
Huntington Bank Pavilion at Northerly Island bus 146 south on State
Lincoln Park Zoo/Conservatory* bus 151 north on Dearborn (or on Michigan north of Washington)
McCormick Place bus 3 south to Michigan or Green Line to Cermak-McCormick Place
Midway Airport Orange Line train from Loop Elevated stations
Museum of Science and Industry bus 6 south on State; Also bus 10 daily Memorial Day through Labor Day

* Also direct service to this location from Ogilvie Transportation Center and/or Union Station at most times. Call 312-836-7000 for details.
 ** Direct service to this location from Ogilvie Transportation Center and Union Station, bus 130 daily, Memorial Day weekend through Labor Day, and bus 128 for Bears games.

Points of Interest

- | | |
|--|---|
| <ul style="list-style-type: none"> Allstate Arena, C-1 Baha'i Temple, A-5 Balzeakas Museum of Lithuanian Culture, I-4 Brickyard Shopping Center, E-3 Brookfield Zoo, G-2 Chicago History Museum, E-6 Chicago Ridge Mall, J-3 Chicago State Univ., K-7 Chinatown, G-6 Concordia University, F-3 Cook County Courts: <ul style="list-style-type: none"> Bridgeview, K-3; Chicago at 26th/California, G-5; Maywood, F-2; Skokie, A-4 Copernicus Center, D-4 Credit Union 1 Arena, F-6 Daley College, J-4 Dawson Technical Institute, H-6 DePaul University, Lincoln Park, E-6 DeVry University, D-5 Dominican University, E-3 DuSable Museum, H-7, I-7 Edens Plaza, A-4 Fashion Outlets of Chicago, C-2 Fort City Mall, I-4 Frank Lloyd Wright Historic District, F-3 Garfield Park Conservatory, F-5 Golf Mill Shopping Center, A-2 Greektown, F-6 Guaranteed Rate Field (White Sox), H-6 Harlem/Irving Plaza, D-3 Hawthorne Race Course, G-4 Hines VA Hospital, G-2 Illinois Holocaust Museum & Information Center, A-4 Illinois Institute of Technology, G-6 Illinois Medical District, F-5 International Museum of Surgical Science, E-6 Jane Addams Hull House Museum, see UIC, F-6 Kendall College, E-6 Kennedy-King College, I-6 Lexington College, F-6 Lincoln Park Zoo and Conservatory, E-6 Lincolnwood Town Center, B-5 Loyola Medical Center, G-2 | <ul style="list-style-type: none"> Loyola University, Lake Shore, C-6 Malcolm X College, F-5 McCormick Place, G-6 Midway Airport, I-4 Moraine Valley College, K-2 Morton College, H-4 Museum of Science & Industry, H-8, I-7 National-Louis University, A-5 National Museum of Mexican Art, G-6 National Veterans Art Museum, D-4 Northeastern Illinois University, C-5 North Park University, D-5 North Riverside Park Mall, G-3 Northwestern Business College, I-3 Northwestern University, Evanston, A-6 Notebaert Nature Museum, E-6 Oakton Community College, A-1, B-4 O'Hare Airport, C-1 Oliver-Harvey College, K-7 Oriental Institute, H-8 Orland Square Mall, L-2 Polish Museum of America, F-6 Prairie Avenue Historic District, G-7 Pullman Community Center, K-7 Pullman Historic District, K-7 Ryan Field (Northwestern Univ. Wildcats football), A-5 St. Xavier University, K-5 Seat Geek Stadium, I-3 Smart Museum, H-8 South Shore Cultural Center, I-8 Stevens Convention Center, C-2 Triton College, E-2 Truman College, D-6 United Center (Bulls, Blackhawks), F-5 University of Chicago & Medical Center, H-8, I-7 UIC (University of Illinois at Chicago), F-6 Ukrainian National Museum, F-5 Westfield Old Orchard, A-4 Wintrust Arena (DePaul Univ. Blue Demons basketball, Chicago Sky), G-7 Wrigley Field (Cubs), D-6 Wright College, D-3 |
|--|---|

Service Changes

Bus

Improved Service Hours

#15 Jeffery Local - Later daily evening southbound service - The last southbound trip departs from 47th Red Line at 1am, instead of 12:30am; Earlier weekend/holiday northbound service - The first northbound trip departs from 103rd/Stony Island at approximately 4:30am, instead of 5am.

#31 31st - Earlier AM rush service in both directions. The first eastbound trip departs from the Ashland Orange Line station at 6:30am, instead of 10am. The first westbound trip departs from 33rd Place/King Drive at 7am, instead of 10am.

New Bus Routes

#52 Kedzie - Formerly the #52 Kedzie/California route, this new route operates in both directions between Kedzie/33rd and Kedzie/Chicago. Service north of Kedzie/Chicago has been discontinued. The first northbound trip departs from Kedzie/63rd at 4:30am on weekdays, 5am on Saturdays, and 6am on Sundays/holidays. The first southbound trip departs from Kedzie/Chicago at 4:50am on weekdays, 5:20am on Saturdays, and 6:10am on Sundays/holidays. Note - #94 California now operates north of Chicago Avenue with buses making all stops previously served by route #52 between Chicago and Addison/Rockwell.

#94 California - Formerly the #94 South California route, this new route operates in both directions via California between 74th/Damen and Addison/Rockwell, providing customers with improved connections to CTA's Orange, Pink, Green, and Blue CTA rail lines. Transfer is available between #94 and #52 buses at Chicago/Sacramento for travel to or from north of Chicago Avenue in both directions.

New Routing

#157 Streeterville/Taylor - Service has been extended via Ogden, Cermak, and Pulaski to the Pulaski & Pink Line station. Buses no longer operate via California, 16th, and Washienaw. The first eastbound trip departs from the Pulaski Pink Line station at 5:20am. The last eastbound trip departs from the Pulaski Pink Line station at 6:05pm.

Train

Improved Service Hours

Brown Line - Later weekday and Saturday service between Kimball and the Loop. The last southbound trip from Kimball departs at 1:30am, instead of 1:00m. The last northbound trip from the Loop departs at 2am, instead of 1:30am. The later service to the Loop replaces the former late-evening Kimball-Belmont shuttle train services.

Blue Line - More frequent midday and early evening weekday service.



June 2020

CTA and Pace Bus Routes

- CTA bus routes (1-206)
- CTA Jump route
- CTA Hyde Park bus routes (171, 172 and 182)
- Pace bus routes (208 and up)
- Pace Pulse route
- Part-time service only
- Night Owl service only
- No stops along bus route
- Limited stops along bus route
- Bus route terminal

All CTA and Pace bus routes are accessible

CTA Trains and Stations

Trains operate daily unless noted.

- Blue Line: Between O'Hare, Downtown, and Forest Park
- Brown Line: Between Kimball and Downtown
- Green Line: Between Harlem Lake, Downtown, and Loyola
- Orange Line: Between Midway Airport and Downtown
- Pink Line: Between 54th/Cermak and Downtown
- Purple Line: Between Linden and Howard
- Purple Line Express: Between Linden and Downtown, weekday rush periods only
- Red Line: Between Downtown, Dan Ryan, and 95th/Dan Ryan
- Yellow Line: Between Dempster-Skokie and Howard

Free train connections at station

Other Symbols

- Accessible station
- Sheltered bicycle parking
- Auxiliary station entrances
- Faceted machines and staff at this entrance
- No farecard machines or staff at this entrance
- Boarding in direction shown only

Metra Commuter Rail

- Station served daily
- Station served weekdays only
- Station served weekday rush periods only

Other Symbols

- Point of interest
- Park & Ride lot
- Expressway or tollway
- 3600N Chicago street numbers

Chicago street numbers start at State and Madison downtown. State Street divides east and west addresses, and Madison Street divides north and south addresses. Suburban street numbers vary; not all use Chicago's system. One mile is equal to 1609 street numbers. Example: Montrose (4400 N) is one mile north of Addison (3600 N).



Special UPS limited-stop service

Schedule coincides with street changes. Call 312-836-7000 for details.

- 189 to/from 69th station (CTA Red Line)
- 380 to/from Midway station (CTA Orange Line)
- 392 to/from Cicero station (CTA Green Line)
- 386 to/from 95th station (CTA Red Line)
- 890 to/from Harvey, Homewood, Chicago Heights

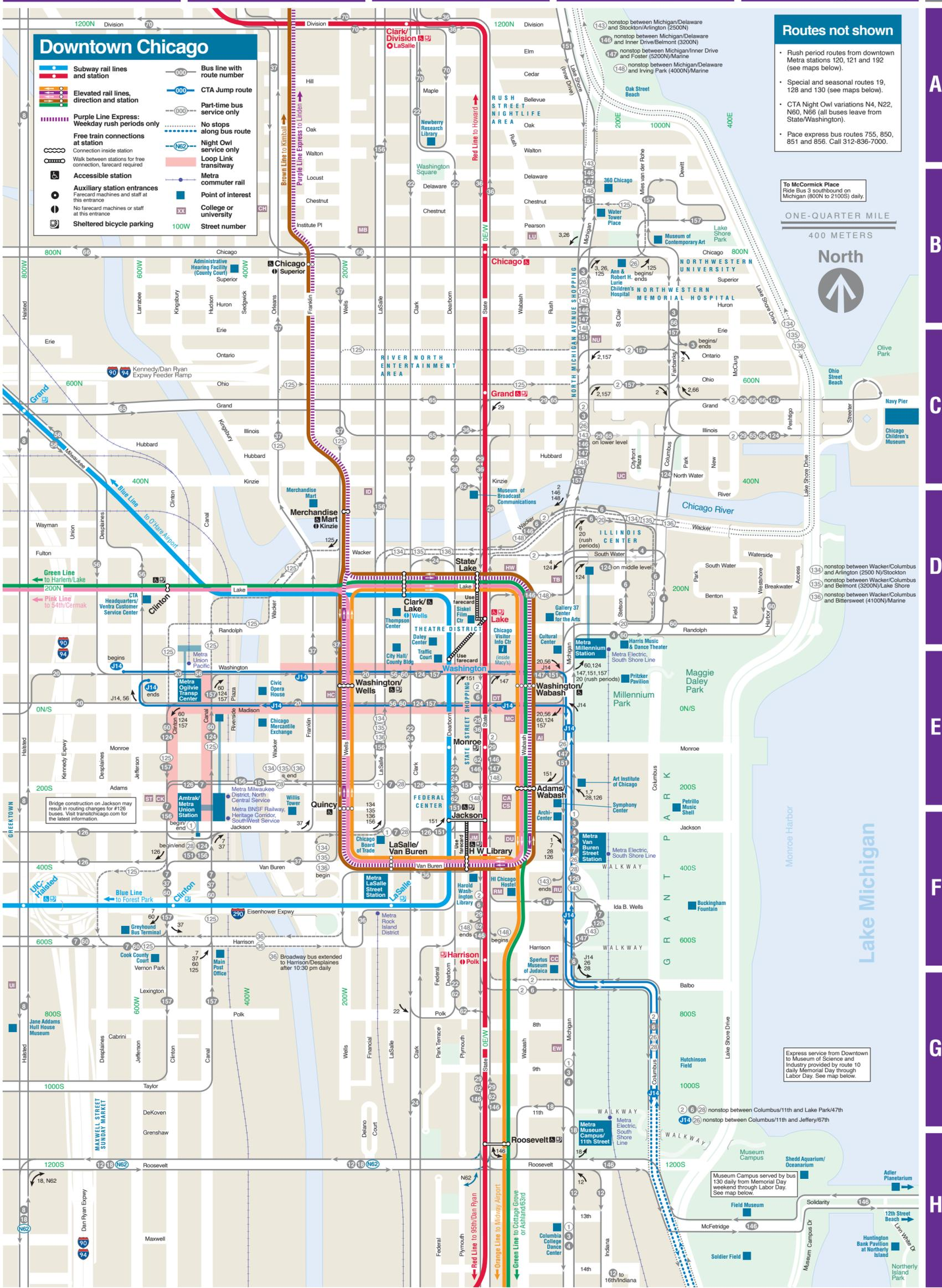
169 69th-UPS Express

UPS

69th Station

Red Line

See schedule



Routes not shown

- Rush period routes from downtown Metra stations 120, 121 and 192 (see maps below).
- Special and seasonal routes 19, 128 and 130 (see maps below).
- CTA Night Owl variations N4, N22, N60, N66 (all buses leave from State/Washington).
- Pace express bus routes 755, 850, 851 and 856. Call 312-836-7000.

To McCormick Place
Ride Bus 3 southbound on Michigan (800N to 2100S) daily

ONE-QUARTER MILE
400 METERS

North

nonstop between Michigan/Delaware and Stockton/Arlington (2500N)

nonstop between Michigan/Delaware and Inner Drive/Belmont (3200N)

nonstop between Michigan/Inner Drive and Foster (5200N)/Marine

nonstop between Michigan/Delaware and Irving Park (4000N)/Marine

nonstop between Wacker/Columbus and Arlington (2500 N)/Stockton

nonstop between Wacker/Columbus and Belmont (3200N)/Lake Shore

nonstop between Wacker/Columbus and Bittersweet (4100N)/Marine

Express service from Downtown to Museum of Science and Industry provided by route 10 daily Memorial Day through Labor Day. See map below.

nonstop between Columbus/11th and Lake Park/47th

nonstop between Columbus/11th and Jeffrey/67th

Museum Campus served by bus 130 daily from Memorial Day weekend through Labor Day. See map below.

Downtown Points of Interest

- Railroad Terminals:**
- LaSalle St. Station (Metra), F-11
 - Millennium Station (Metra, South Shore), D-12
 - Ogilvie Transp. Center (Metra), E-10
 - Union Station (Amtrak, Metra), E-10
- Adler Planetarium, H-13**
- Administrative Hearing Facility (County Court), B-10**
- Ann & Robert H. Lurie Children's Hospital, B-12**
- ArchiCenter, E-12**
- Art Institute of Chicago, E-12**
- Beaches:**
- Oak St., A-12; Ohio St., C-13; 12th St., H-13
- Buckingham Fountain, F-12**
- Chicago Board of Trade, F-11**
- Chicago Children's Museum, C-13**
- Chicago Cultural Center, D-12**
- Chicago Mercantile Exchange, E-10**
- City Hall/County Building, E-11**
- Civic Opera House, E-10**
- Columbia College Dance Center, H-11**
- Cook County Court (Harrison/Clinton), F-9**
- CTA Headquarters, D-9**
- Daley Center, E-11**
- Federal Buildings and Courts, E-11**
- Field Museum, H-13**
- Gallery 37 Center for the Arts, D-12**
- Grant Park Festivals, F-12**
- Greyhound Bus Terminal, F-9**
- Harold Washington Library, F-11**
- Harris Music & Dance Theater, D-12**
- Heritage Corridor, South-West Service Jackson**
- HI Chicago Hostel, F-11**
- Huntington Bank Pavilion at Northery Island, H-13**
- Illinois Center area, D-12**
- Jane Addams Hull-House Museum, G-9**
- Maggie Daley Park, E-12**
- Main Post Office, F-10**
- Maxwell Street Sunday Market, H-9**
- Merchandise Mart, D-10**
- Museum of Broadcast Communications, D-11**
- Museum of Contemporary Art, B-12**
- Navy Pier, C-13**
- Newberry Research Library, A-11**
- Northerly Island Park, H-13**
- North Michigan Ave. shopping area, C-12**
- Northwestern Memorial Hospital, B-12**
- Petrillo Music Shell, E-12**
- Pritzker Pavilion, E-12**
- Shedd Aquarium/Oceanarium, H-13**
- Siskel Film Center, D-11**
- Soldier Field (Bears), H-13**
- Sperthus Museum of Judaica, G-12**
- State Street shopping, E-11**
- Symphony Center, E-12**
- Theatre District, D-11**
- Thompson (State of Illinois) Center, D-11**
- Traffic Court (in Daley Center), D-11**
- Ventra Customer Service Center, D-9**
- Visitor Information Center, D-12**
- Water Tower Place, B-12**
- Willis Tower, E-10**
- 360 Chicago, B-12**

Colleges and Universities

- CA** Career colleges, E-11
- CC** Columbia College, F-11
- CH** Cooking and Hospitality Institute of Chicago, B-10
- CK** Chicago-Kent College of Law (IIT), E-9
- CS** Chicago Semester, E-11
- DU** DePaul University, Downtown, F-11
- EW** East-West University, G11
- HW** Harold Washington College, D-11
- HC** Harrington College of Design, E-10
- ID** Institute of Design-IIT, D-10
- DT** Int'l Academy of Design & Technology, E-11
- JM** John Marshall Law School, F-11
- LU** Loyola University, Water Tower, B-11
- MB** Moody Bible Institute, B-10
- MC** McCormack College, E-11
- NU** Northwestern University School of Physical Therapy, B-12
- RM** Robert Morris University, F-11
- RU** Roosevelt University, F-11
- AI** School of the Art Institute, E-11
- ST** Stuart School of Business (IIT), E-9
- TB** Taylor Business Institute, D-11
- UC** University of Chicago Gleacher Center, C-12
- UI** University of Illinois at Chicago, G-9

Rush Period Buses from Downtown Metra Train Stations



Other Special and Seasonal Routes

